

FIRE HAS A PLAN 00 YOU?

Get prepared for the Bush Fire Season and make your Bush Fire Survival Plan Now. Go to www.myfireplan.com.au and discuss with your family what to do if a fire starts near you.

Bush Fire Survival Map



Warialda

What is Your Bush Fire Threat?

You and your property are likely to be directly impacted by flame, deadly levels of radiant heat, significant embers and smoke from a bush fire. The risk of death and property destruction from bush fire is greatest in this area. Leaving early is your safest option.



Radiant Heat Impact

You and your property are likely to be impacted by deadly levels of radiant heat, significant embers and smoke from a bush fire. You and your property must be well prepared if you choose to stay and defend.



Ember Impact

You and your property are likely to be impacted by lower levels of radiant heat, significant embers and smoke from a bush fire. You and your property must be well prepared if you choose to stay and defend.



Be Aware

Embers can cause fires kilometres from the main fire and can impact on houses up to one hour before the fire arrives and several hours after the fire has passed. It only takes one emberto ignite your house and property. Ensure that you and your property are well prepared and monitor your property carefully during a bush fire.



Neighbourhood Safer Place

Neighbourhood Safer Places are a Place of Last Resort during a bush fire. Have you identified a Neighbourhood Safer Place and Other Safer Locations in your Bush Fire Survival Plan?

Your nearest NSP is located at:

Cnr Gwydir Highway and Holden St

Warialda Showground



Main Road

Roads may become impassable during a bush fire Your safest option is to Leave Early.



Leave Early

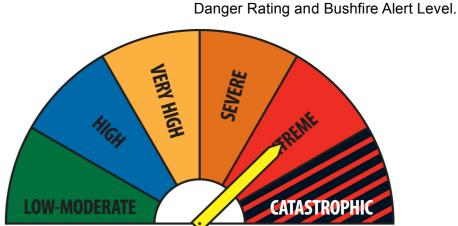
Leaving early means leaving LONG before a bush fire is in your area. On days of Catastrophic fire danger you should leave early in the morning or even the night befo

Have a Back Up Plan

Your Bush Fire Survival Options



Stay informed about local fire conditions. Check the NSW RFS website or listen to the local emergency radio broadcaster for information on the Fire





The needle indicates the Fire Danger Rating.

The Three Bush Fire Alert Levels.

NOTE: Impact areas have been prepared at a community level and are based on an Extreme Fire Danger Rating. Information provided on this map is not to be used for building / planning purposes.

A well designed and prepared building will provide more protection against bush fire.



KEEP YOURSELF INFORMED

Emergency Local Broadcaster ABC Local Radio 819 AM ABC Local Radio 99.1 FM

Live Traffic Information Line: 132 701

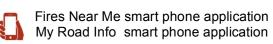
www.facebook.com/nswrfs

www.twitter/nswrfs

BFMC Approval: 28 September 2016







PRODUCTION INFORMATION

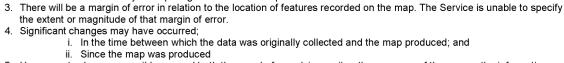
Base Data: LPI Cadastral and Topographical Databases Map Projection: GCS GDA 1994

Print Date: March 2017

Produced by: NSW Rural Fire Service

WARNING INFORMATION

1. This map has been prepared by the NSW Rural Fire Service ("The Service") using data supplied to it by other agencies and entities. See the "Data Dictionary" for further information about the sources of this data. The Service has not verified or checked the data used to prepare this map. The map may contain errors and omissions. The Service has not made any attempt to ground truth the map.



5. Users must, wherever possible, ground truth the map before relying on it or the accuracy of the map or the information recorded on the map for any purpose. 6. The Service accepts no responsibility for any injury loss or damage arising from the use of this map or any errors or omissions in the information recorded on the map.