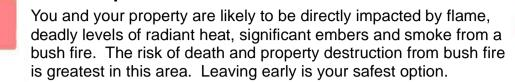


Bush Fire Survival Map



Berowra Community

What is Your Bush Fire Threat?





Radiant Heat Impact

You and your property are likely to be impacted by deadly levels of radiant heat, significant embers and smoke from a bush fire. You and your property must be well prepared if you choose to stay and defend.



Ember Impact

You and your property are likely to be impacted by lower levels of radiant heat, significant embers and smoke from a bush fire. You and your property must be well prepared if you choose to stay and defend.



Be Aware

Embers can cause fires kilometres from the main fire and can impact on houses up to one hour before the fire arrives and several hours after the fire has passed. It only takes one ember to ignite your house and property. Ensure that you and your property are well prepared and monitor your property carefully during a bush fire.



NOTE: Impact areas have been prepared at a community level and are based on an Extreme Fire Danger Rating. Information provided on this map is not to be used for building / planning purposes.

A well designed and prepared building will provide more protection against bush fire.



Neighbourhood Safer Place

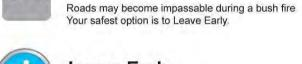
Your nearest NSP is located at:

Wirrina Street, Berowra Heights

St Bernards Parish

Know the Fire Danger Rating

Neighbourhood Safer Places are a Place of Last a Neighbourhood Safer Place and Other Safer Locations in your Bush Fire Survival Plan?



Leave Early

Your safest option is to Leave Early.

Main Road

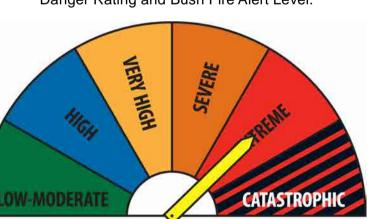
Leaving early means leaving LONG before a bush fire is in your area. On days of Catastrophic fire danger you

Your Bush Fire Survival Options





Stay informed about local fire conditions. Check the NSW RFS website or listen to the local emergency radio broadcaster for information on the Fire Danger Rating and Bush Fire Alert Level.





The needle indicates the Fire Danger Rating.

The Three Bush Fire Alert Levels.







KEEP YOURSELF INFORMED

Emergency Local Broadcaster ABC Local Radio 702 AM ABC National Radio 576 AM RTA Traffic Info Line: 132 701

www.twitter/nswrfs









PRODUCTION INFORMATION Re-Print Date: 24 July 2017

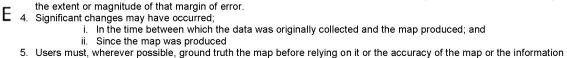
Base Data: LPMA Casastre and Topo Database Map Projetion: GCS GDA 1994 Produced by: Sarah Kemble 1 grid square = 1 km² Scale = 1 : 10,000

BFMC Approval: 25 November 2015

WARNING INFORMATION

1. This map has been prepared by the NSW Rural Fire Service ("The Service") using data supplied to it by other agencies and entities. See the "Data Dictionary" for further information about the sources of this data. The Service has not verified or checked the data used to prepare this map. The map may contain errors and omissions. The Service has not made any attempt to ground truth the map.

3. There will be a margin of error in relation to the location of features recorded on the map. The Service is unable to specify



recorded on the map for any purpose 6. The Service accepts no responsibility for any injury loss or damage arising from the use of this map or any errors or omissions in the information recorded on the map.

FIRE HAS A PLAN bo You?

Get prepared for the Bush Fire Season and make your Bush Fire Survival Plan Now. Go to www.myfireplan.com.au and discuss with your family what to do if a fire starts near you.