

# **GET READY FOR A BUSH FIRE**









Get prepared for the Bush Fire Season and make your Bush Fire Survival Plan Now. Go to www.myfireplan.com.au and discuss with your family what to do if a fire starts



# Bush Fire Survival Map



# **MAIANBAR**

# What is Your Bush Fire Threat?

You and your property are likely to be directly impacted by flame, deadly levels of radiant heat, significant embers and smoke from a bush fire. The risk of death and property destruction from bush fire is greatest in this area. Leaving early is your safest option.



### Radiant Heat Impact

You and your property are likely to be impacted by deadly levels of radiant heat, significant embers and smoke from a bush fire. You and your property must be well prepared if you choose to stay and defend.



# **Ember Impact**

You and your property are likely to be impacted by lower levels of radiant heat, significant embers and smoke from a bush fire. You and your property must be well prepared if you choose to stay and defend.



### Be Aware

Embers can cause fires kilometres from the main fire and can impact on houses up to one hour before the fire arrives and several hours after ther fire has passed. It only takes one ember to ignite your house and property. Ensure that you and your property are well prepared and monitor your property carefully during a bush fire.



NOTE: Impact areas have been prepared at a community level and are based on an Extreme Fire Danger Rating. Information provided on this map is not to be used for building / planning purposes.

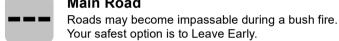
A well designed and prepared building will provide more protection against bush fire. See the accompanying Preparation Map for more information.



# **Neighbourhood Safer Place**

Neighbourhood Safer Places are a Place of Last Resort during a bush fire. Have you identifed a Neighbourhood Safer Place and other safer

locations in your Bush Fire Survival Plan? Your nearest NSP is located at: Open Space Karra Karook Street North, (Off Pacific Crescent) Maianbar



Leaving Early means leaving long before a bush fire is in your area. On days of Catastrophic Fire Danger you should leave early in the morning or even the night before.

# **Your Bush Fire Survival Options**



Have a Back Up Plan!

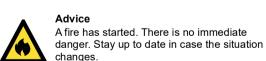
Stay informed about local fire conditions. Check the NSW RFS website or listen to the local emergency radio broadcaster for information on the Fire Danger Rating and Bushfire Alert



#### **Bush Fire Alert Levels Emergency Warning** An Emergency Warning is the highest level of

## Bush Fire Alert. You may be in danger and need to take action immediately. Any delay now puts your life at risk.

There is a heightened level of threat. Conditions are changing and you need to start taking action now to protect you and your family.



# **KEEP YOURSELF INFORMED**

**Emergency Local Broadcaster** ABC Sydney 502 AM ABC Radio National 576 AM RMS Traffic Info. Line: 132 701 www.facebook.com/nswrfs

www.twitter.com/nswrfs

**BUSH FIRE INFORMATION LINE** 



Hazards Near Me smart phone application

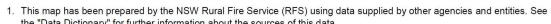
Live Traffic smart phone application

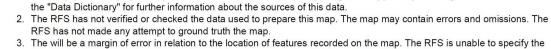
# PRODUCTION INFORMATION

Base Data: LPMA Casastre and Topo Database Map Projection: GCS GDA 1994 BFMC Approval: 15 August 2024

Produced by: NSW RFS Community Protection Planning

# **WARNING INFORMATION**





extent of magnitude of that margin of error. . Significant changes may have occurred; i. In the time between which the data was originally collected and the map produced; and, ii. Since the map was produced.

6. The RFS accepts no responsibility for any injury, loss or damage arising from the use of this map or any errors or omissions

. Users must, wherever possible, ground truth the map before relying on it or the accuracy of the map or the information recorded on the map for any purpose. in the information recorded on the map.

There are four simple steps to get ready for a bush







**KEEP**