

Bush Fire Survival Map



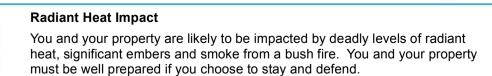
Hillgrove

What is Your Bush Fire Threat?

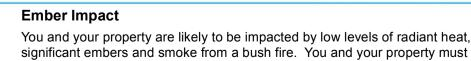


You and your property are likely to be directly impacted by flame, deadly levels of radiant heat, significant embers and smoke from a bush fire. The risk of death and property destruction from bush fire is greatest within this zone.

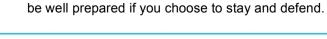












Be Aware

Leaving early is your safest option.

Embers can cause fires kilometres from the main fire and can impact on houses up to one hour before the fire arrives and several hours after the fire has passed. It only takes one ember to ignite your house and property. Ensure that you and your property are well prepared and monitor your property carefully during a bush fire.



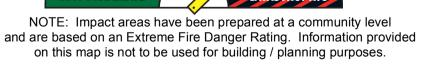
A well designed and prepared building will provide more protection against bush fire.

Your Bush Fire Survival Options





Stay informed about local fire conditions. Check the NSW RFS website or listen to the local emergency radio broadcaster for information on the Fire Danger Rating and Bush Fire Alert Level.









Hillgrove

Neighbourhood Safer Place

Neighbourhood Safer Places are a *Place of Last Resort* during a bush fire. Have you identified a Neighbourhood Safer Place and Other Safer ocations in your Bush Fire Survival Plan?



Main Road

Roads may become impassable during a bush fire

Your nearest NSP is located at:



Leave Early

PRODUCTION INFORMATION

Lea∨ing early means leaving LONG before a bush fire is in your area. On days of Catastrophic fire danger you Hillgrove Sports & Recreation Ground should leave early in the morning or even the night before. Cnr Brackin and Hargrave Sts

KEEP YOURSELF INFORMED

Emergency Local Broadcaster ABC Local Radio 101.9 FM 819 AM RMS Traffic Info Line: 132 701





Base Data: LPI Casastral and Topographical Database Map Projection: GCS GDA 1994 Print Date: 1 March 2017 Produced by: NSW Rural Fire Service

www.rfs.nsw.gov.au WARNING INFORMATION

- 1. This map has been prepared by the NSW Rural Fire Service ("The Service") using data supplied to it by other agencies and entities. See the "Data Dictionary" for further information about the sources of this data.
- 2. The Service has not verified or checked the data used to prepare this map. The map may contain errors and omissions. The Service has not made any attempt to ground truth the map. 3. There will be a margin of error in relation to the location of features recorded on the map. The Service is unable to specify
- the extent or magnitude of that margin of error. 4. Significant changes may have occurred;
- i. In the time between which the data was originally collected and the map produced; and ii. Since the map was produced 5. Users must, wherever possible, ground truth the map before relying on it or the accuracy of the map or the information
- recorded on the map for any purpose. 6. The Service accepts no responsibility for any injury loss or damage arising from the use of this map or any errors or
- omissions in the information recorded on the map.